

Trail Guide


Kasha-Katuwe Tent Rocks National Monument



WELCOME TO KASHA-KATUWE TENT ROCKS NATIONAL MONUMENT

The Bureau of Land Management (BLM) manages Kasha-Katuwe Tent Rocks National Monument to protect its geologic, scenic and cultural values. The agency enjoys a partnership with the Pueblo de Cochiti, the University of New Mexico, and Sandoval County to provide access, facility development and maintenance, resource protection, research opportunities, public education and enjoyment.

The Pueblo de Cochiti has always considered this area a significant place. "Kasha-Katuwe" means "white cliffs" in



the traditional Keresan language of the pueblo. Under the BLM's administration, these lands were designated as an Area of Critical Environmental Concern and contain a National Recreational Trail. On January 17, 2001, Kasha-Katuwe Tent Rocks was designated a national monument.

The boulder "cap" protects the fragile tent-shaped formation beneath it.

Of Time and the Rocks

Located on the Pajarito Plateau in north-central New Mexico, the Kasha-Katuwe Tent Rocks National Monumer is a remarkable outdoor laboratory offering an opportunity to observe, study, and experience the geologic processes that shape natural landscapes. The elevation of the national monument ranges from 5,570 feet to 6,760 feet above sea level.

The cone-shaped tent rock formations are the products of volcanic eruptions that occurred 6 to 7 million years ago and left pumice, ash and tuff deposits over 1,000 feet

thick. Tremendous explosions from the Jemez volcanic field spewed pyroclasts (rock fragments), while searing hot gases blasted down slopes in an incandescent avalanche called a "pyroclastic flow." In close inspections of the arroyos, visitors will discover small, rounded, translucent obsidian (volcanic glass) fragments created by rapid cooling. Please leave these fragments for others to enjoy.

Precariously perched on many of the tapering hoodoos are boulder caps that protect the softer pumice and tuff below. Some tents have lost their hard, resistant caprocks and are disintegrating. While fairly uniform in shape, the tent rock formations vary in height from a few feet to 90 feet.

As the result of uniform layering of volcanic material, bands of grey are interspersed with beige and pink-colored rock along the cliff face. Over time, wind and water cut into these deposits creating canyons and arroyos, scooping holes in the rock, and contouring the ends of small, inward rayines into smooth semi-circles.

Historical and Cultural Perspective

The complex landscape and spectacular geologic scenery of the national monument has been a focal point for visitors for centuries. Surveys have recorded many archaeological sites reflecting human occupation spanning 4,000 years. During the 14th and 15th centuries, several large ancestral pueblos were established and their descendants, the Pueblo de Cochiti, still inhabit the surrounding area.

In 1540, the Spanish explorer Francisco Vasquez de Coronado made mention of the Pueblo de Cochiti in their diaries. Throughout the 17th century, settlers would follow Juan de Oñate's route along the Rio Grande Valley, bringing trade, farming and domestic animals, and claiming land grants from the Spanish Crown. In 1680, the Cochiti people joined other pueblos in a rebellion that drove the Spaniards south to El Paso, Texas. By 1870, iron rails stretched into the territory of New Mexico bringing loggers, miners and others to enjoy its rich batural resources.

Plants and Animals

In the midst of the formations, clinging to the cracks and crevices high on the cliff face, the vibrant green leaves and red bark of the manzanita shrub stand in sharp contrast to the muted colors of the tocks. A hardy evergree the manzanita produces a



Manzanita-used for medicinal purposes by Native Ameircans.

pinkish-white flower in the spring that adds to the plant's luster. Other desert plants found in the area include

Indian paintbrush, Apache plume, rabbitbrush, and desert marigold.



The House Finch is commonly seen at Tent Rocks – the male has a bright red chest while the female is brown with bold streaks.

Depending on the season, you are likely to see a variety of birds. Red-tailed hawks, Ruby-crowned Kinglets, House Finches, violet-green swallows, Hepatic Tanagers, and an occasional golden eagle soar above the area or use piñon-covered terrain near the cliffs.

The ponderosa pine and piñon-juniper woodlands provide habitat for big game and nongame animals. Elk, mule deer, and wild turkey frequent the higher elevations. Coyotes, chipmunks, rabbits, and ground squirrels are prevalent.

Getting There

The pational monument includes 5,610 acres of public land located 35 miles south of Santa Fe and 52 miles north of Albumerque, with the most direct access from Interstate 25. From Albuquerque, take the exit for Santo Domingo/Cochiti Lake Recreation Area (Exit 259) off I-25 onto NM Route (SR) 22. Follow the signs on SR 22 to Cochiti Pueblo and Kasaa Katuwe Tent Rocks National Monument. Turn right off SR 22 at the pueblo turquoise-colored water towers onto the access road, Tribal Route 92, which connects to BLM Road 1011/FS 266. From the fee station, travel 5 miles to the national monument's designated parking/picnic area and trailhead. Recreation vehicles (RV's) are not suggested on the gravel road leading to the Veterans' Memorial Overlook.

From Santa Fe, take the Cochiti Pueblo Exit 264 off I-25 onto NM Route (SR)16. Turn right off SR 16 onto SR 22 and follow the signs to Cochiti Pueblo and the national monument.

A pertion of the 5-mile access road to the national monument crosses Pueblo de Cochiti tribal land. Along with the pueblo, neighbors in the vicinity include the Santo Domingo Indians, the Jemez Indians, private and owners, the Santa Fe National Forest and State of New Mexico. Please respect these landowners and their property. Restrictions are posted.



educational groups.

aeologic observation and plant identification. Both segments of the trail begin at the designated monument parking area. The Cave Loop Trail is 1.2 miles long, rated as easy and portions are ADA accessable. The more difficult Canyon Trail is a 1.5-mile trek up a narrow canyon with a steep (630-ft) climb to the mesa top for excellent views of the Sangre de Cristo, Jemez, Sandia mountains and the Rio Grande Valley. Both trails are maintained: however. during inclement weather the canyon may flash flood and lightning may strike the ridges.

Veterans' Memorial Scenic Overlook

The Veterans' Memorial Scenic Overlook was dedicated in 2004, to all American Veterans. The overlook provides spectacular vistas of Camada and Peralta canyons, the Dome Wilderness and Jemez mountains, Travel 9 miles west on TR 92/BLM 1011 to the parking area and overlook. The overlook offers a quiet area for contemplation and reflection. Road conditions and access are seasonal.

At the overlook, you will find ADA-accessible picnic areas, restrooms, trails and facilities.

Your Safety, Our Concern

Water

There is no drinking water available at the monument. Please bring your own drinking water.

Holiday Closures

The national monument will be closed Thanksgiving, Christmas eve and day, and New Years day. Open Easter Sunday at 1:00 p.mf. Free Fee Day

Weather

During periods of inclement weather, the access road may wash out or become impassible. Contact the BLM or the fee booth for current road conditions.

National Recreational

The National Recreational Trail is for foot travel only, and contains two segments that provide opportunities for birdwatching.

Day Use Only

closing time.

Visitation Hours

will close to arriving

Visitors must be out of

fee booth gated area by

visitors at 6 p.m.

will close to arriving visitors at 4 p.m.

Camping, fires, cooking, shooting, collecting plants and rocks, defacing and climbing on the tent rocks are prohibited.

Glass containers can be hazardous and are best left at home. View the national monument on foot; to reduce erosion, stay on the designated trail. Motorized vehicles and mountain bikes are



Hikers enjoy all seasons at the Monument.

permitted only on the access road and designated parking areas. Please observe the posted speed limit.

Winter (November 1 to March 10) - 8 a.m. to 5 p.m.; gates

Summer (March 11 to October 31) = 7 a.m. to 7 p.m.; gates

Pueblo de Cochiti

Please respect the traditions and privacy of the Pueblo de Cochiti. Photography, drawings, and recordings are not permitted in the Pueblo or on Tribal land without permit.

Emergency Assistance - Call 911 for the Sandoval County Sheriff's Office

Fee Amounts (U.S. Currency and U.S. Bank Checks only) The national monument is a Standard Amenity Fee Site. All your fees are returned to the site for monitoring, maintenance, and improvements. Please have exact change.

Group sizes up to 25 individuals - \$25.

Sold and issued at entrance:

- Senior Pass \$10.
- Annual Pass \$80.
- Military Annual Pass Free*
- Access Pass Free
- Every Kid in the Park Pass (EKIP) Free

Accredited Public/Private Schools/Colleges/

Universities - No fee - Day-use permit required - Call two weeks in advance for a permit and scheduling.

Contact the Bureau of Land Management, Albuquerque District, Rio Puerco Field Office or the KKTR fee booth to obtain day-use permits. Suggested group size is a maximum of 25 persons to reduce impacts to the resources and other visitors.



Rules and Fines

The monument is closed to dogs. Only identifiable service animals are allowed. Failure to comply is subject to a fine not to exceed \$1,000. or imprisonment not to exceed 12 months.

Fines range from \$50 to \$250 for violating federal regulations on fees, speeding, damage to the monument's natural resources, and other infractions. For a complete listing, call BLM Law Enforcement at the Albuquerque District, Rio Puerco Field Office.

Visitor Services

Lost and Found

Check for lost and found items at the KKTR fee booth or the Bureau of Land Management, Albuqurque District Office 505/331-6259.

Convenience Store, Golf Course, Gas and Camping Facilities at Cochiti Lake

Snacks, water, soda, sandwiches and gas can be obtained at the convenience store located near the town of Cochiti Lake. Camping, boating facilities and RV hookups are available at the Cochiti Lake Recreation Area.


Amenities

There are ADA compliant restrooms, picnic facilities and kiosks, however, there is no drinking water - Please bring drinking water!

Bureau of Land Management Albuquerque District Rio Puerco Field Office 100 Sun Ave. NE Pan American Bldg., Suite 330 Albuquerque, NM 87109 505/761-8700, or the Monument 505/331-6259 www.blm.gov/nm



From the Veterans' Memorial Scenic Overlook, you can see spectacular vistas of Camada and Peralta Canyons, the Dome Wilderness, and Jemez Mountains.




Leave

Trace*

LNT.org

To FS 266

PUBLIC LAND





Loop Trail 1.2 mile